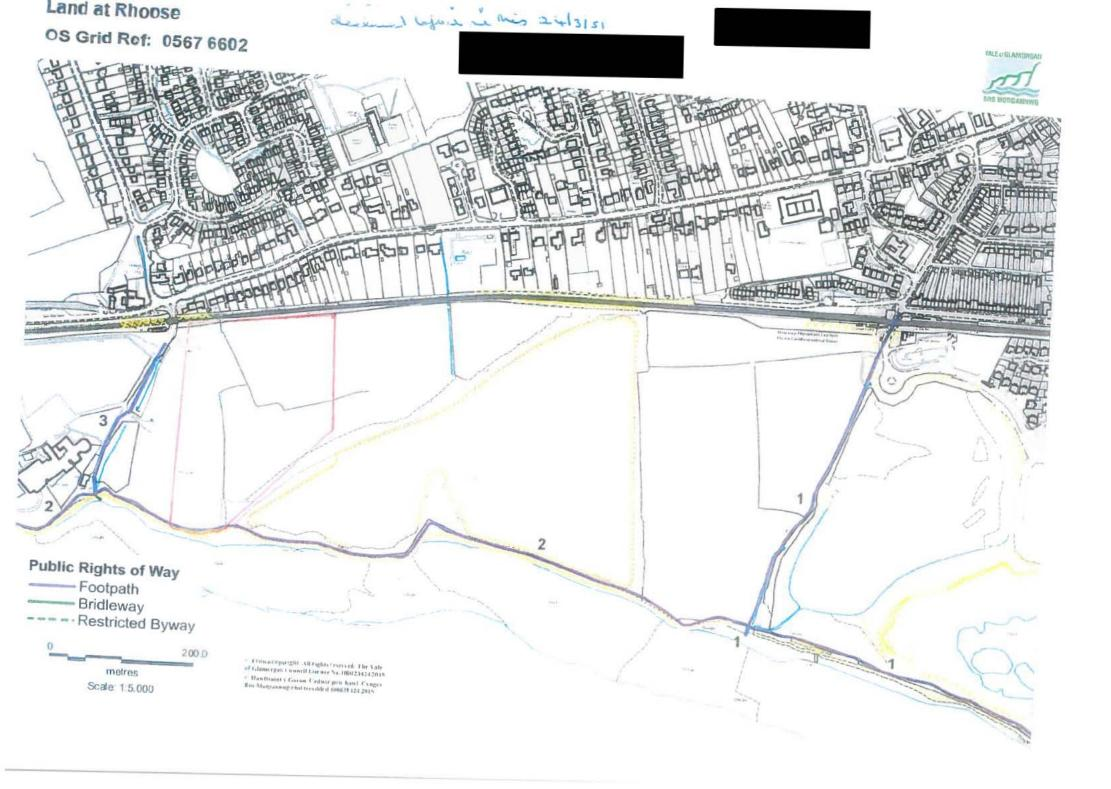
Declaration made under The Highways Act 1980 Section 31 (6)

File Reference	S014
Description	Land at Fontygary Bay, Rhoose
O.S. grid reference	305317 166018
(general location)	
Nearest Town/Village	Rhoose
Town/Community	Rhoose
Council	
Deposit of Statement	24.03.2015
and Map	
Receipt of Statutory	
Declaration	





DEPOSIT OF STATEMENT AND MAP

SECTION 31(6) OF THE HIGHWAYS ACT 1980

To Vale of Glamorgan Council

1. I am and have been since the 29th day of May 1987 the owner within the meaning of the above section of Highways Act 1980 the owner of the land known as the section of Highways Act 1980 the part of which is more particularly delineated on the map accompanying this statement and thereon edged red.

2. The aforementioned land lies in the parish of Rhoose with Porthkerry and the community of Rhoose

3. Ways coloured brown on the said map are byways open to all traffic.

4. Ways coloured red on the said map are restricted byways.


5. Ways coloured green on the said map are public bridleways.

6. Ways coloured purple on the said map are public footpaths (Nos 1, 2, 3 as shown).

7. No other ways over the land have been dedicated as highways.

	8. map.		deposit	: shall	comprise	this	statement	and	accompanying	
Sign	led									
Name							2			
Addr	ess									
Date		2	4 7wh	MARC	M 20	15				
Sign	ed as	wit	tness							
Name										
Addro	ess									
0ccuj	patio	'n								

Page 1 of 1 24/03/2015 10:34 G:\AA WORD\Estate\Footpaths\Section 31 (6) Deposit of statement and map 20150324 docx




STATUTORY DECLARATION

SECTION 31(6) OF THE HIGHWAYS ACT 1980

I [name] DO SOLEMNLY AND SINCERELY DECLARE as follows:

- I, an and have been since 29th day of May 1987 the owner of the land known as Fonmon Castle Estate, part of which is more particularly delineated on the map accompanying this declaration and thereon edged red.
- 2. On the 24th day of March 2015 I deposited with Vale of Glamorgan Council, being the appropriate Council, a statement accompanied by a map delineating my property by red edging which stated that the ways coloured purple on the said map and on the map accompanying this declaration had been dedicated as footpaths. No ways had been dedicated as highways over this part of my property.
- 3. No additional ways have been dedicated over the land edged red on the map accompanying this declaration since the statement dated 24th March 2015 referred to in (2) above footpaths marked in the appropriate colour on the map accompanying this declaration and at the present time I have no intention of dedicating any more public rights of way over my property.

AND I MAKE this solemn declaration on the 25th day of March conscientiously believing it to be true and by virtue of the Statutory Declarations Act 1835.





Page 1 of 1 G:\AAA FONMON TEMPLATES\Section 31 (6) Statutory Declaration 20150325.docx

24/03/2015 13:29